UC Berkeley

UC Berkeley Previously Published Works

Title

Design and Planning Opportunities for the Big Sur Region - UC Berkeley Landscape Architecture

Permalink

https://escholarship.org/uc/item/9g57h4bv

Author

Hindle, Richard

Publication Date

2023-12-10

Peer reviewed

WILDERNESS / UX DESIGN RESEARCH

"Design & Planning Opportunities for the Big Sur Region"

LANDSCAPE ARCHITECTURE AND ENVIRONMENTAL PLANNING
UC BERKELEY
LDARCH 203 - FALL 2023

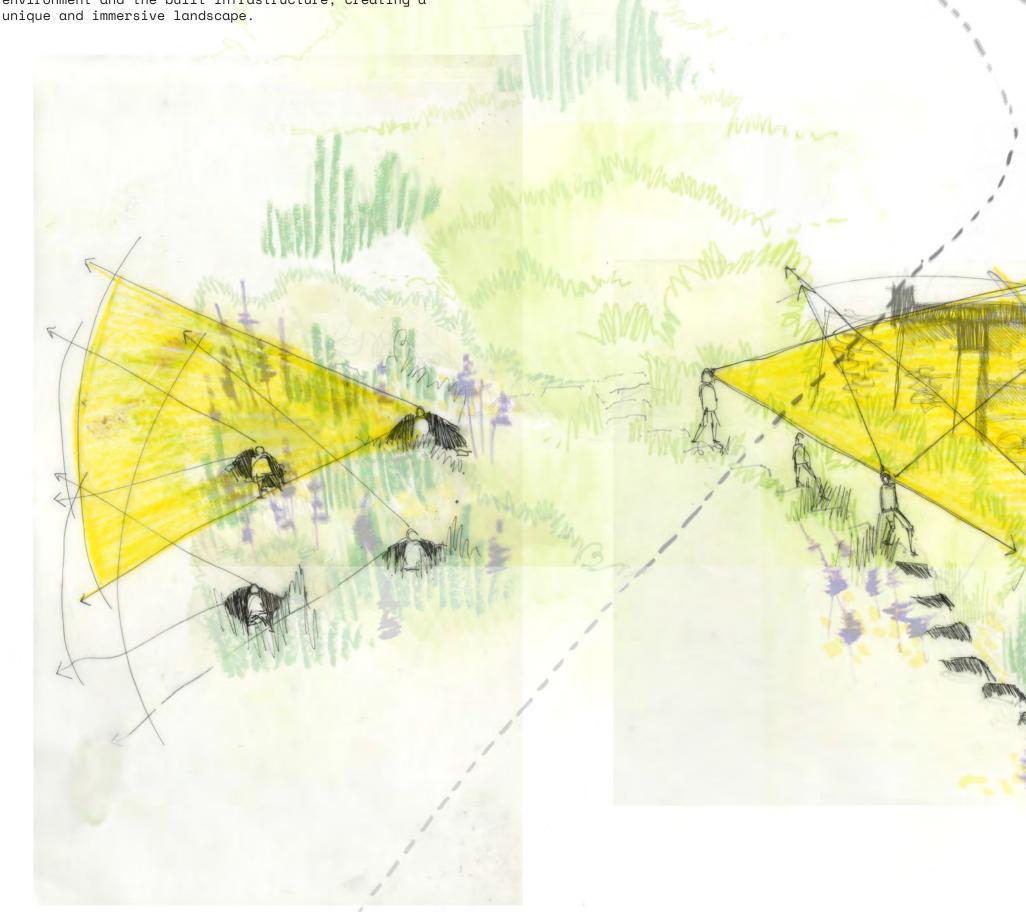
Isaiah Rapko
Olivia Jones
Lynsey Coke-Ferreira
Aishwarya Dharmarajan
Eli Demosthenes
Lulu Liu
Dongni Ma
Luis Lu
Jie Han
Aishvarya Dubey
Alex Jordan
Claudia Lamberty

Instructor: Richard Hindle


Bixby Bridge: Revitalizing the Scenic Overlook

The project aims to elevate the user experience at Bixby Bridge through innovative strategies inspired by the coastal scrub planting community and context of a rugged terrain. Focusing on planting design as a guiding element, the project introduces articulate interventions that seamlessly integrate with the site.

The careful selection and placement of plants serve as visual barriers as we as captivating backdrops to the breathtaking overlooks. The user interface focuses on appreciating the scenic overlook of the ocean and the Bixby Bridge as isolated experiences. This approach not only enriches the aesthetic appeal but also fosters a harmonious connection between the natural environment and the built infrastructure, creating a unique and immersive landscape.



Coastal Scrub Plant Analysis Diagram




Chapparal yucca Coyote bush

California offeeberry

Redberry

Western bracken fern



Site Planting Plan

Existing vegetation

Underpass focal plant:

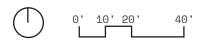
• Chapparal yucca

Background plants:

- Coyote bush
- California coffeeberry
- Redberry
- Western bracken fern
- California sagebrush
- Seaside woolly sunflower

Foreground plants:

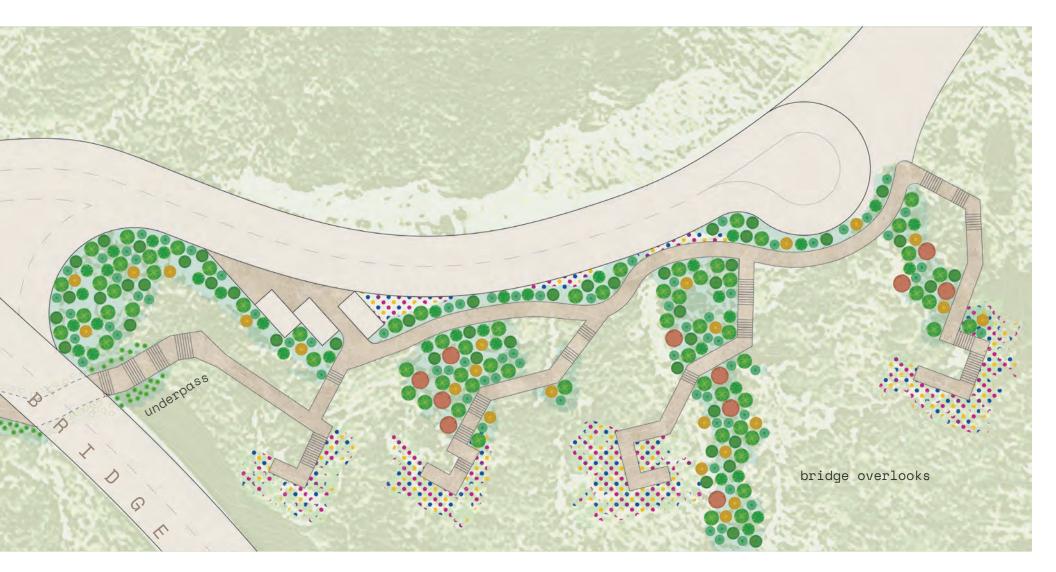
- California hedge nettle
- Silver lupine
- Deer weed
- Blueblossom ceonothus



s ocean overlooks

Underpass Pathway






Overlook Pathway



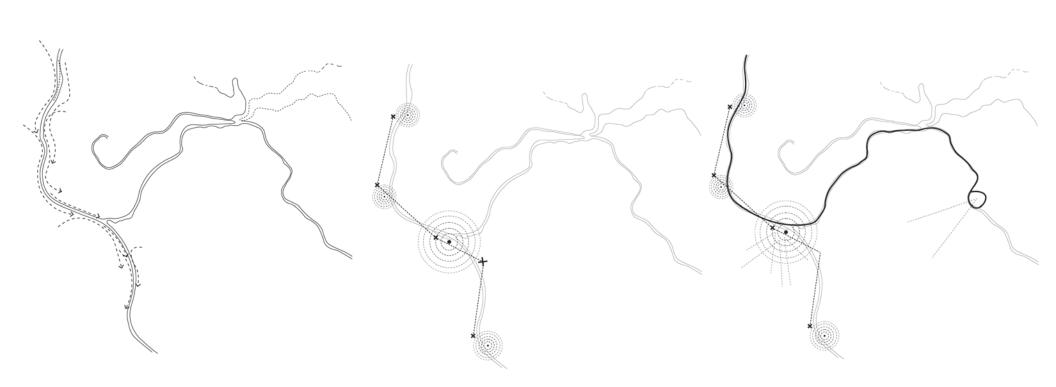




Key

- 1. Highway 1
 2. Bixby Bridge Viewpoint Lookout 1
 3. Coast Road Proposed way to parking
 4. Parking tunnel and Proposed Lookout 2
 5. Bixby Bridge

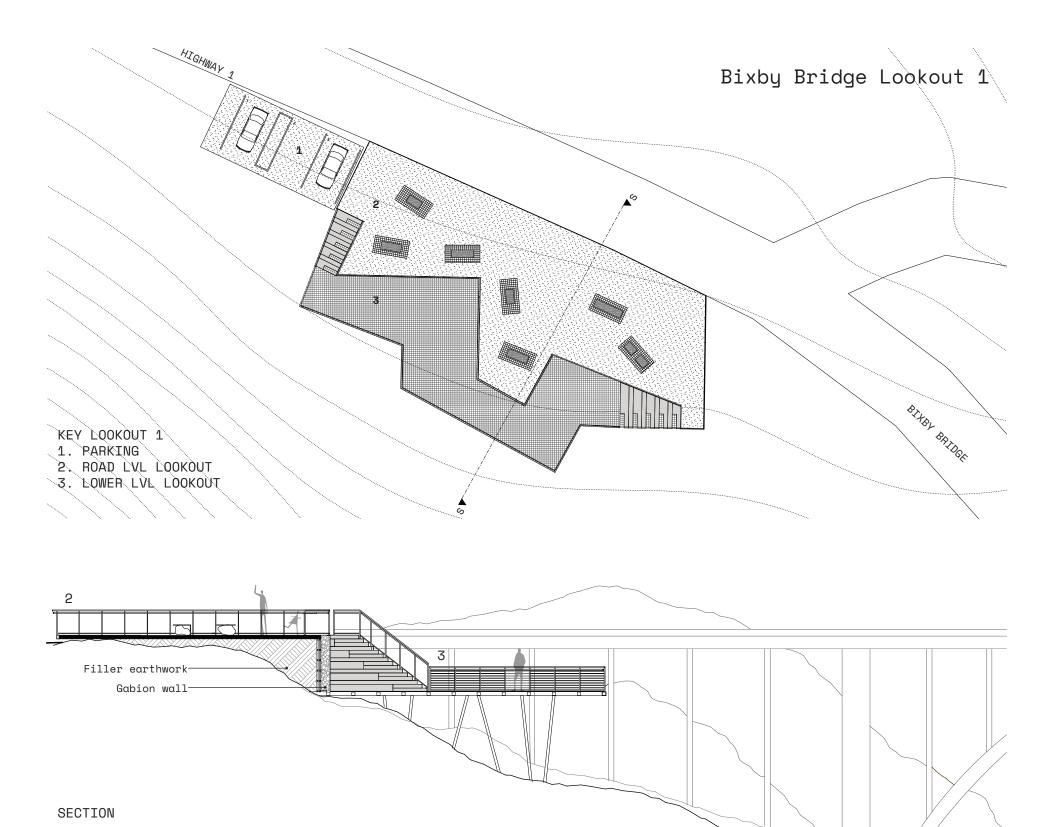
The BIG picture



The roadrunner's map

The photographer's map

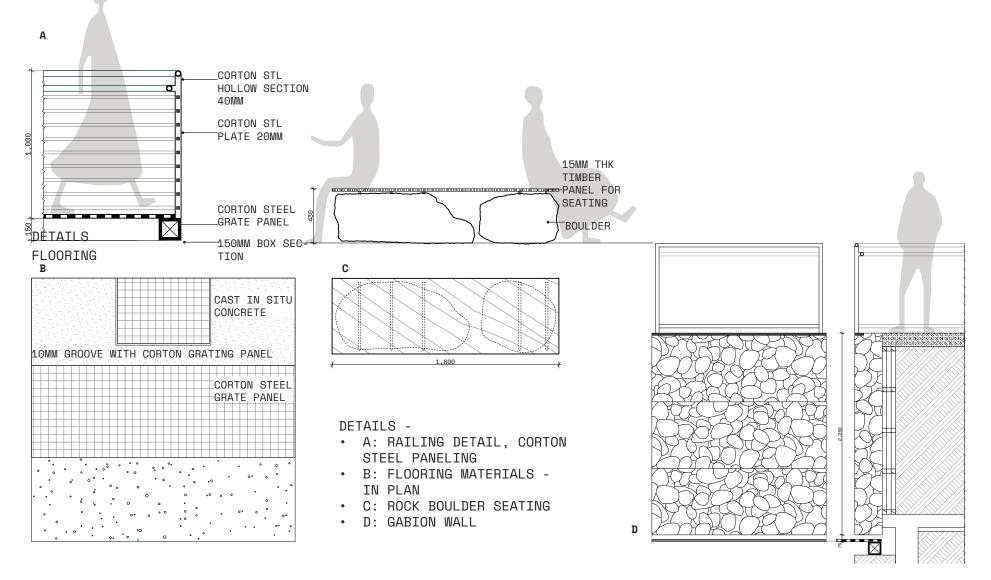
The proposed route map

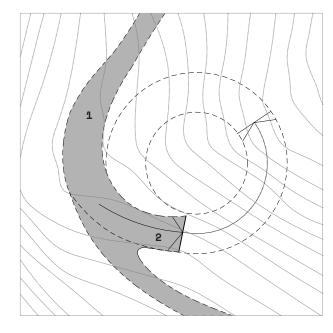


About the project -

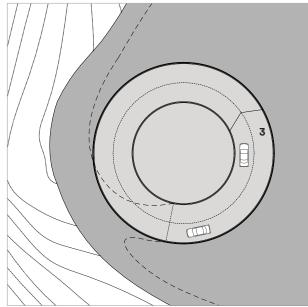
-20ft

The proposal revisits the current observation area adjacent to Bixby Bridge, introducing a multi-tiered viewing platform. This deck **reimagines the lookout as a communal space**, complemented by the majestic bridge as its scenic backdrop. Everyday parking has been moved a mile away to a proposed tunnel, which also unveils **an unexpected second lookout** point, featuring its own deck. The materiality has been limited to corton steel, concrete, timber and sculptural boulder seating

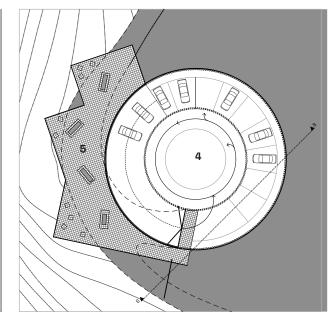




PLAN - COAST ROAD LVL 1. COAST ROAD 2. RAMP ENTRANCE

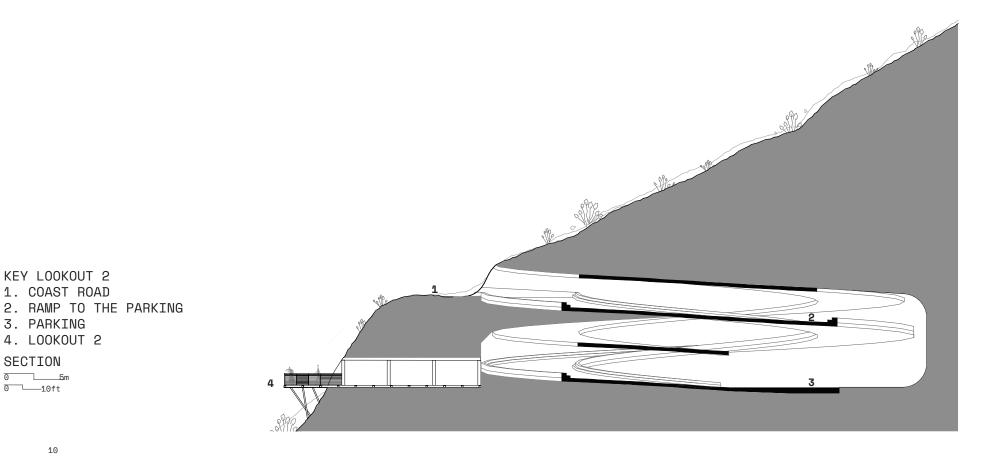



PLAN - TUNNEL RAMP LVL 3. WAY DOWN TO PARKING



PLAN - PARKING + LOOKOUT 2 4. PARKING 5. LOOKOUT 2

Proposed Parking tunnel and Lookout 2



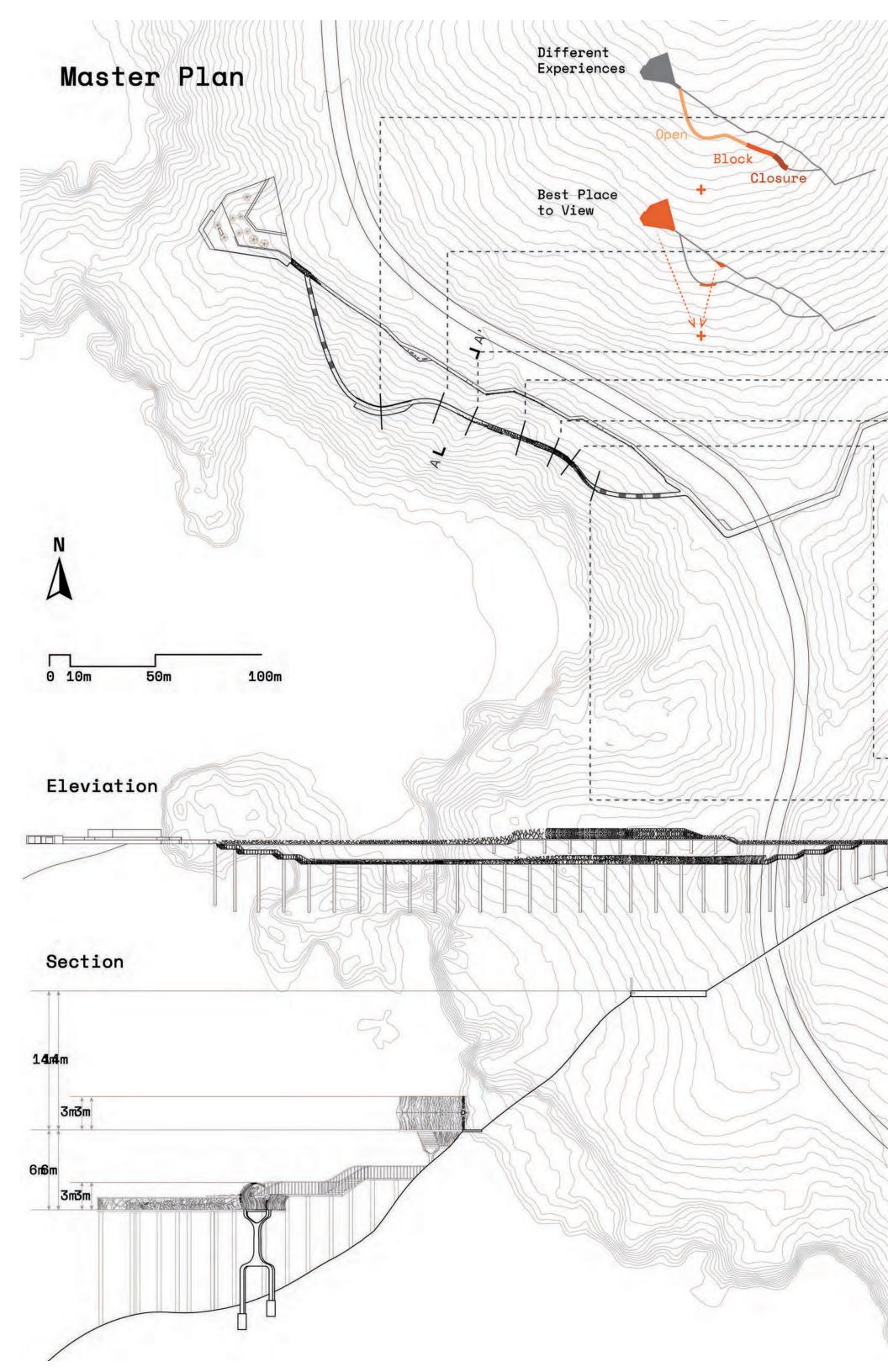


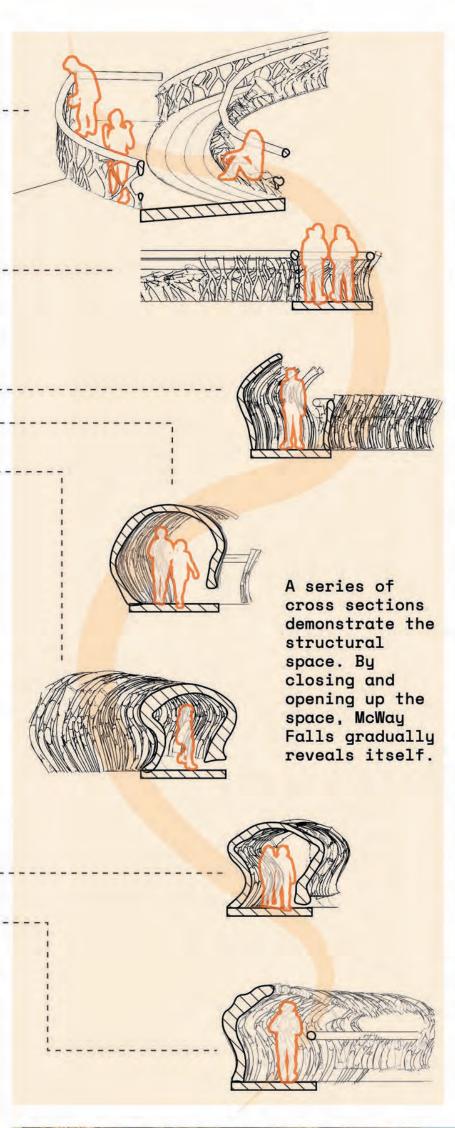
SECTION $\begin{array}{c|c} \hline 0 & \underline{} \\ \hline 0 & \underline{} \\ \hline 0 & \underline{} \\ \hline \end{array}$


10


KEY LOOKOUT 2 1. COAST ROAD


3. PARKING 4. LOOKOUT 2

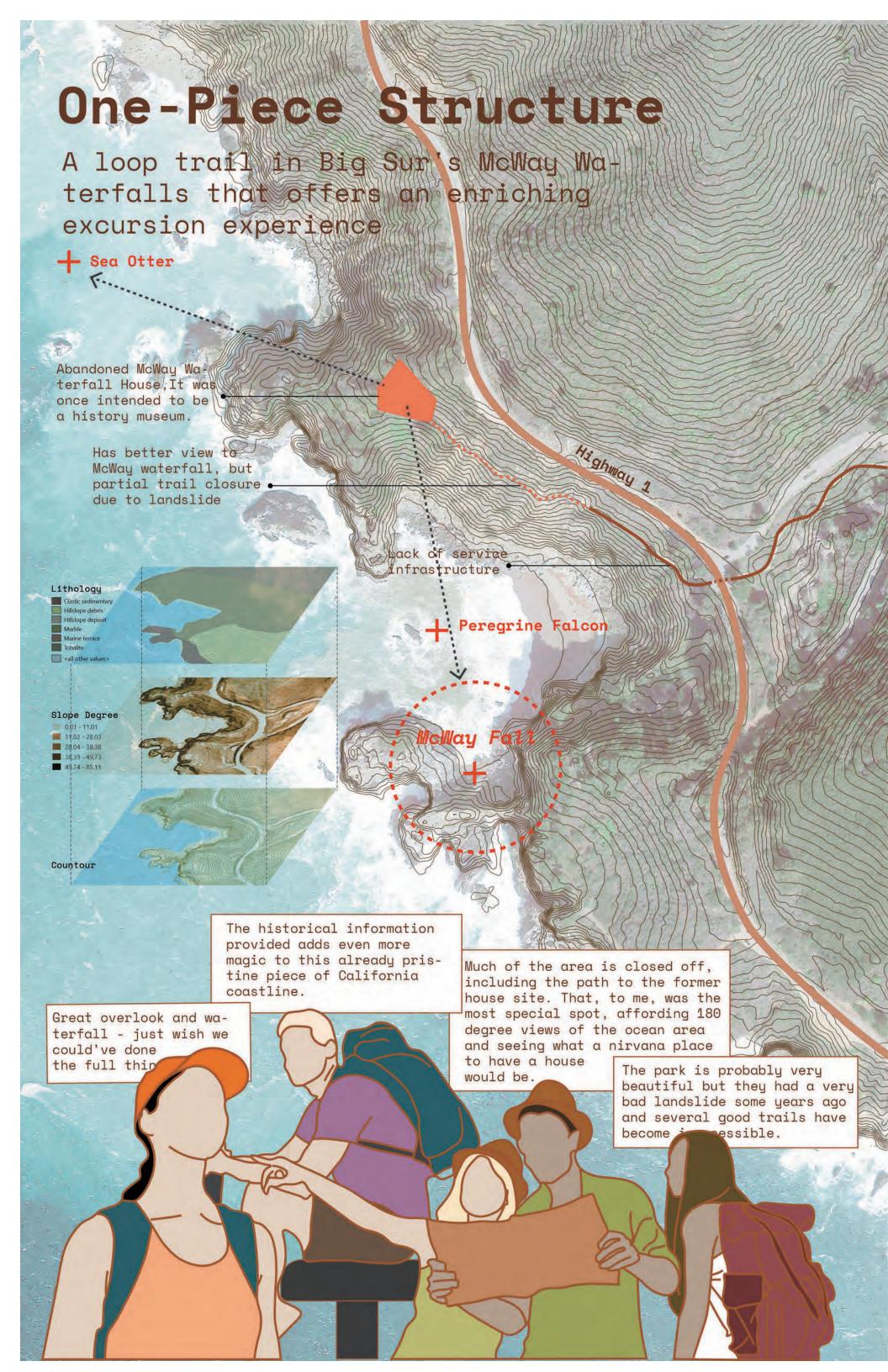













Inspiration From Live Oak Root



Taking inspiration from the roots of the oak tree, the density of the roots is utilized to create a different spatial experience, blocking the view; incorporating signage to show Big Sur's history

- Big Sur was home to people of three separate groups: the Ohlone, the Esselen, and the Salinan.



- Their food sources through the seasons moving in fall to the oak groves to collect acorns;



 in spring to the open meadows full of tender greens;



Watercress Montia perfoliata

- in winter to the coastal to find shell



Functional Plants



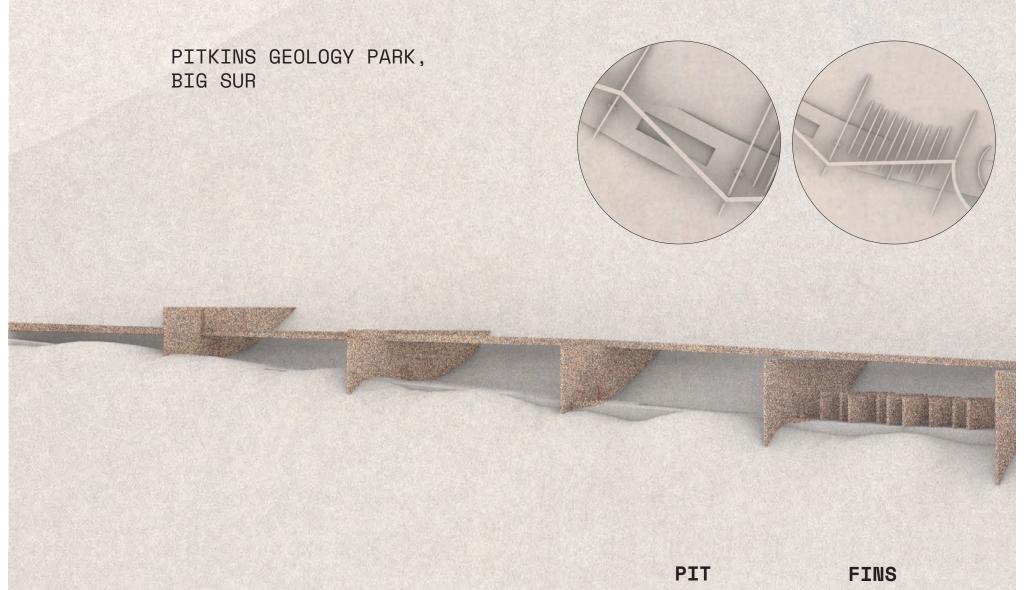
Chlorogalum

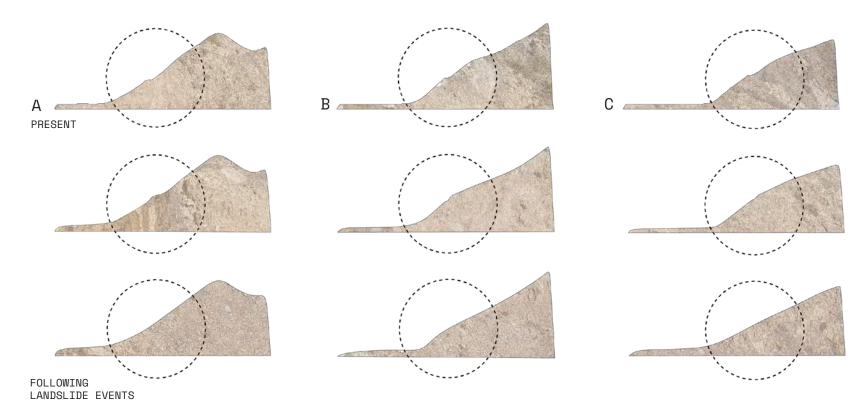
Willow Branches were woven into fish traps and watertight baskets.

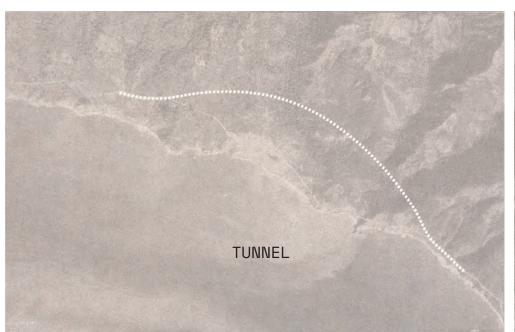
were used to stupefy and catch fish in the streams and to make a shampoolike soap. Very Dense


















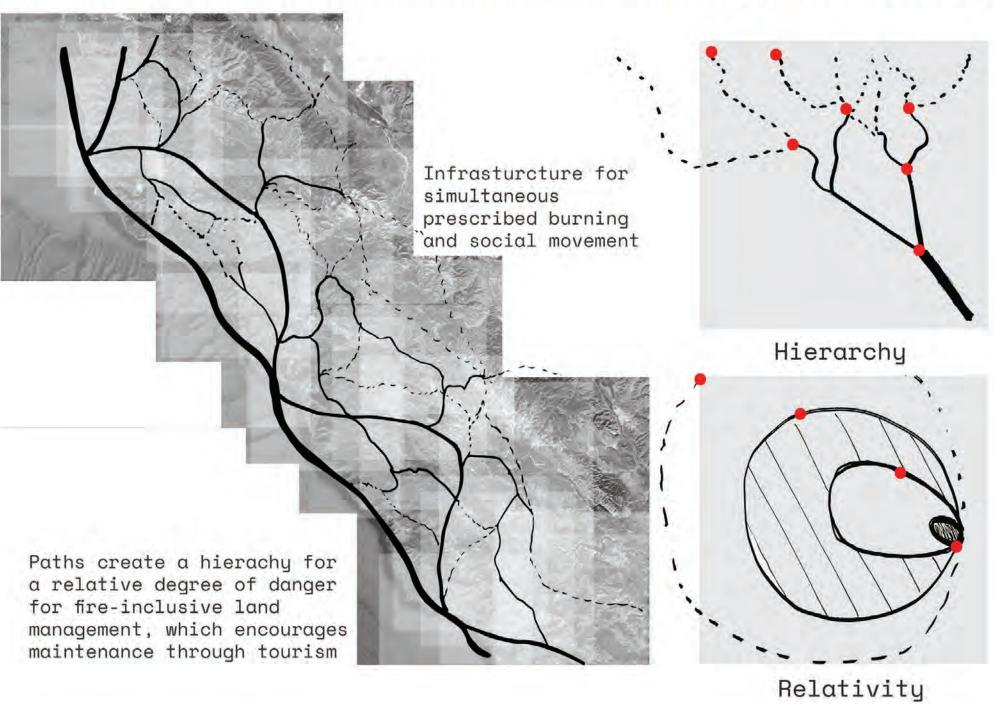














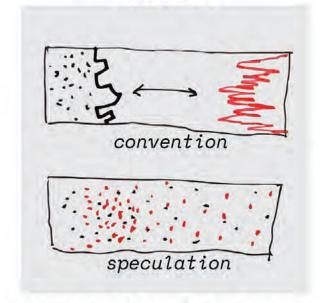
Density



Fire as Ground



Contrast



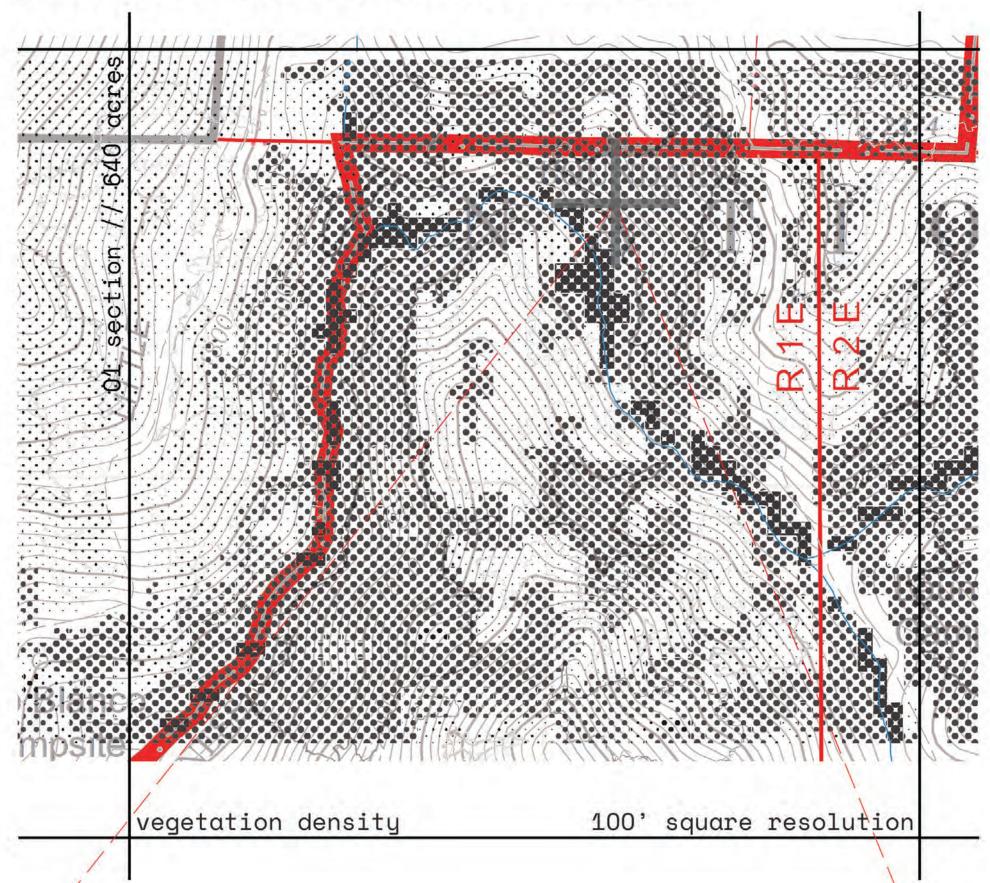
Accessible Processes




Mosaic


Rotational Burning

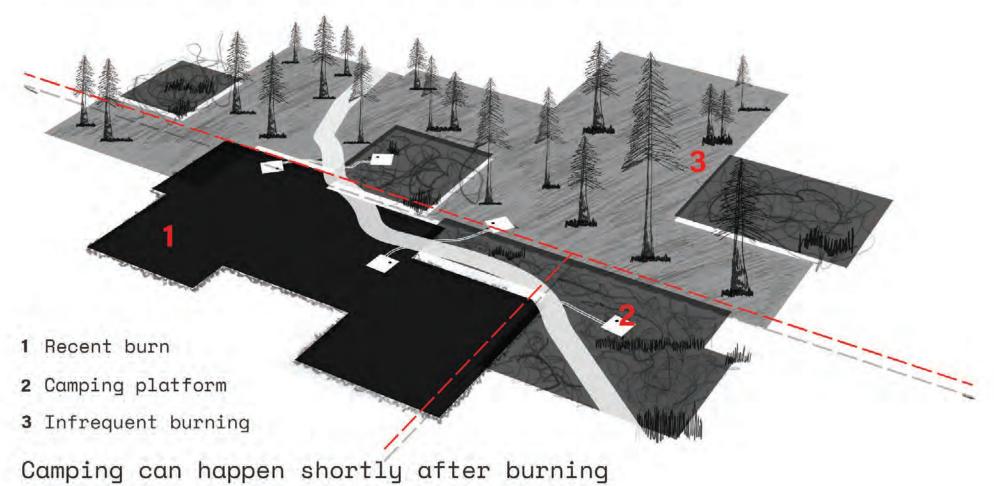
WILDERNESS density mosaic <coarse>

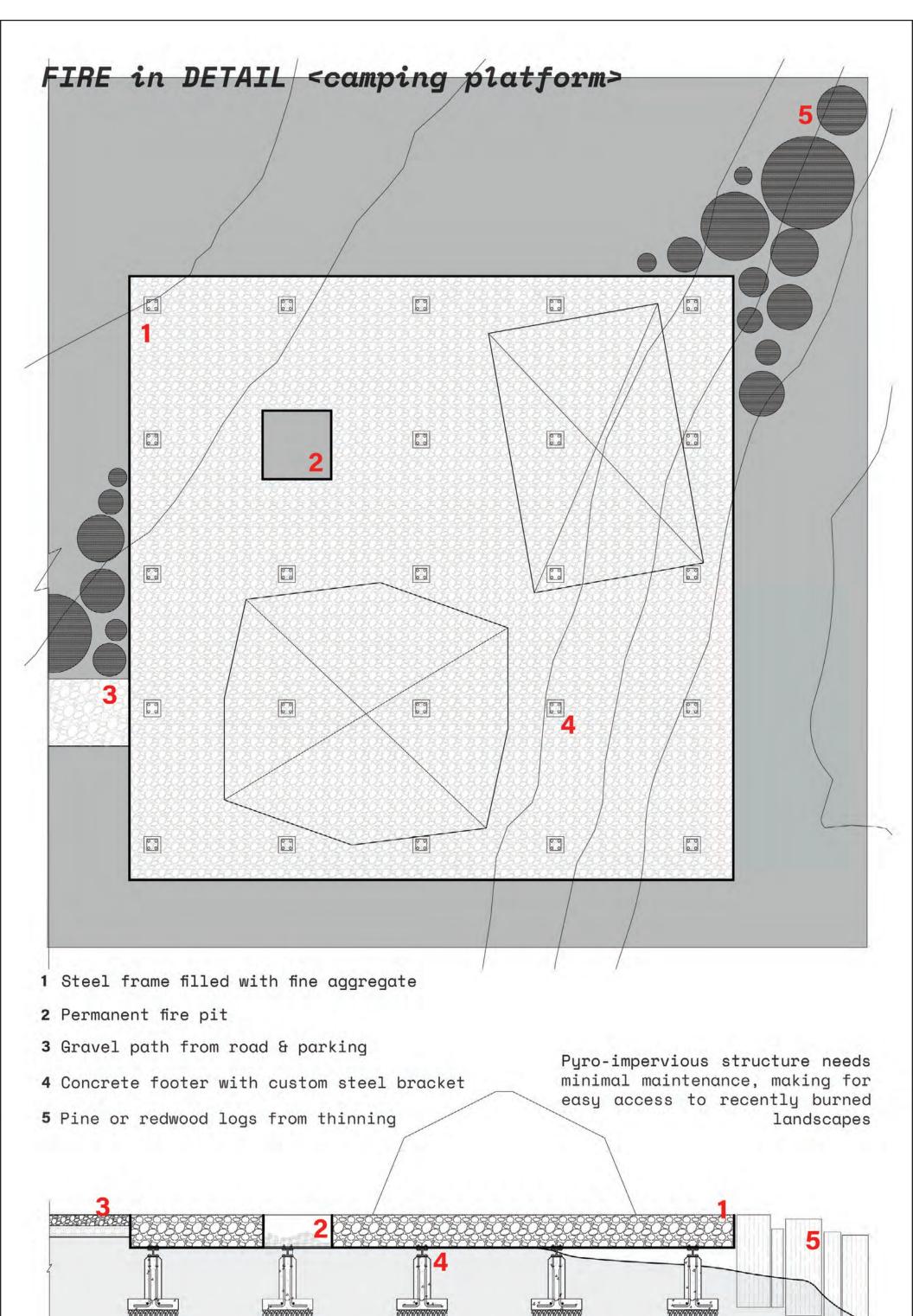


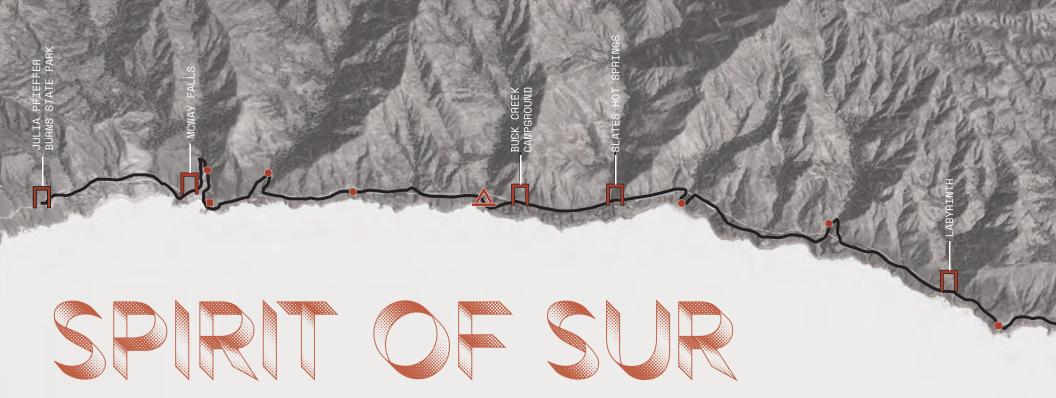


CAMPGROUND density mosaic <fine>









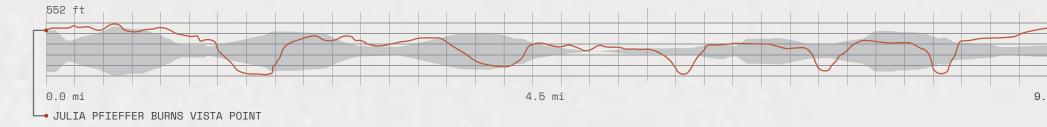
A TREK ALONG THE COAST







SENSORY EXPERIENCE & ELEVATION



TRAIL CONDITION



SPIRIT OF SUR TRAIL

OLIVA JONES

LENGTH: 17.4 MI

ELEVATION GAIN: 1,551 FT

ROUTE TYPE: POINT-TO-POINT

WAYPOINT REST AREA & AMENITIES

CAMPGROUND



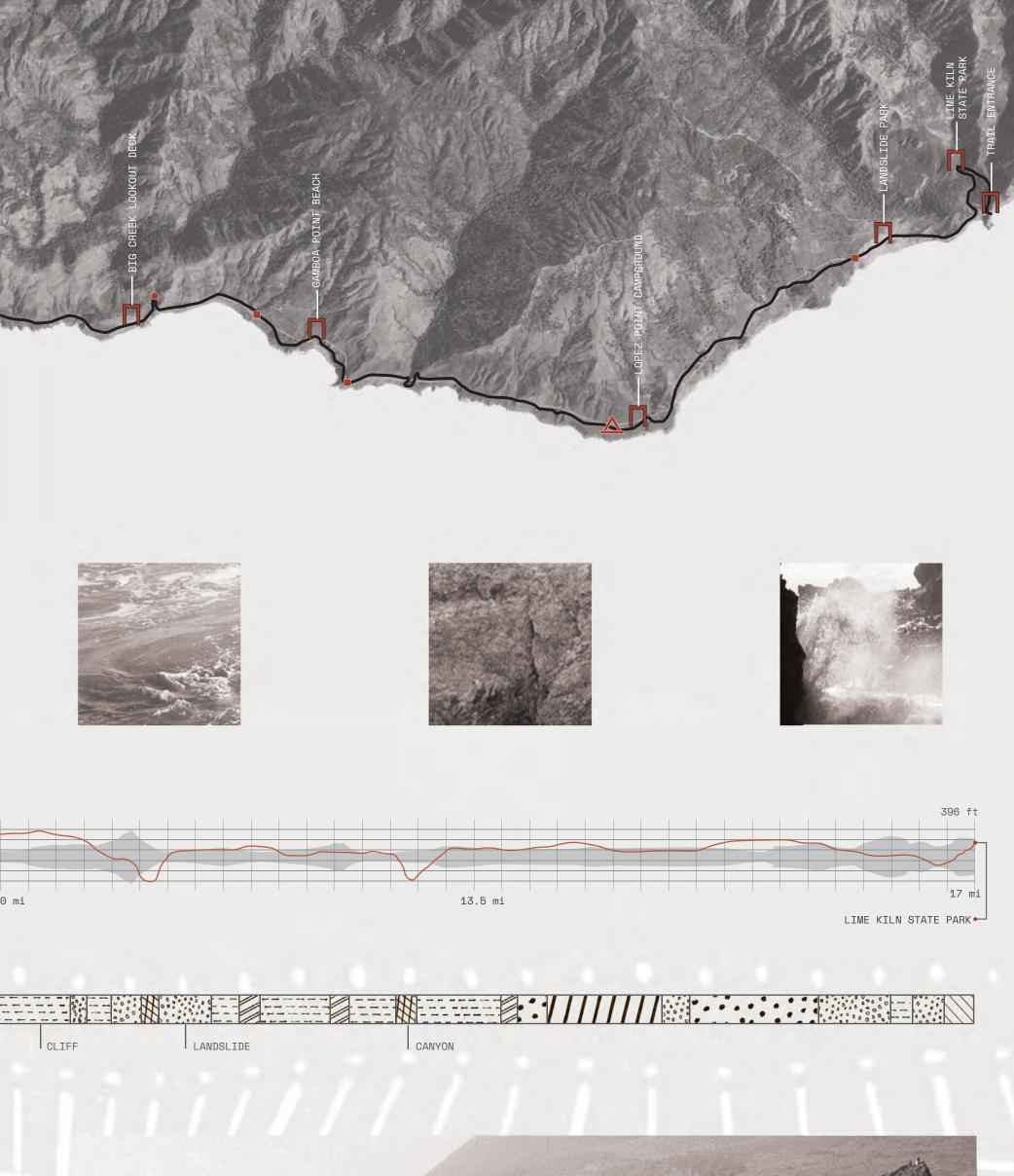
RESTORATION HUB

OVERVIEW

This trail celebrates the sublime qualities found in Big Sur – awe, wonder, light, color, and texture – all serving as defining elements for individuals seeking to rediscover their connection with the land. This trail guides users through modern complexities by breaking barriers and inviting exploration within 4th nature. The Spirit of Sur Trail design provides new opportunities for restoring ecosystem habitats, cultural sites, and community partnerships with municipalities.

PSYCHOGEOGRAPHY

The Spirit of Sur Trail utilizes psychogeography, a concept of exploring how geographical spaces influence emotions and behavior. Psychogeography delves into diverse activities that heighten awareness of our surroundings, emphasizing senses and emotions in relation to place. This trail is designed as a sensory journey. As users walk, their physical interactions deeply impact how they understand the world. Through moving around, over, and under, the mind-body connection will uncover hidden dimensions of the dynamic environment of Big Sur.







WAYPOINT PORTAL



FENCE STEP OVER



SUN BENCH



TRASH BIN

WAYFINDING & TRAIL IDENTITY

WAYFINDING

Wayfinding elements play a pivotal role in trail navigation within this landscape. Corten steel is used across all wayfinding and trail elements to provide a sense of trail identity. Location awareness is key when trekking across a varied and dynamic landscape. These strategic yet minimal interventions not only enhance safety but also promote responsible trail exploration and environmental conservation for restoring ecosystem habitats, cultural sites, and community partnerships with municipalities.

TRAIL EXPERIENCE (RIGHT)

The Spirit of Sur Trail confronts the existing boundaries of the coastline and seamlessly weaves above, below, and on highway one. Beyond a mere path, this trail responds to the dynamically shifting landscape conditions, urging users to engage with native and emerging ecosystems through restoration efforts and educational opportunities.

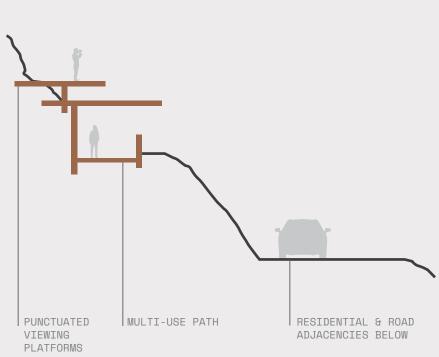





WATER STATION

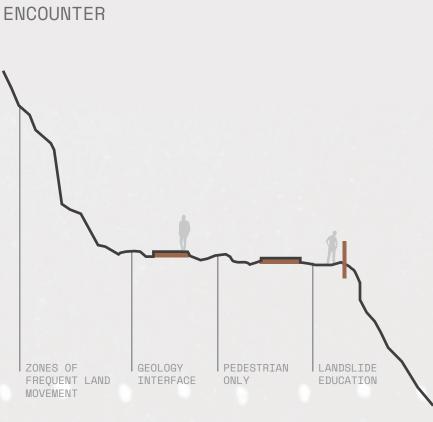
TRAIL EXPERIENCE





EMBED





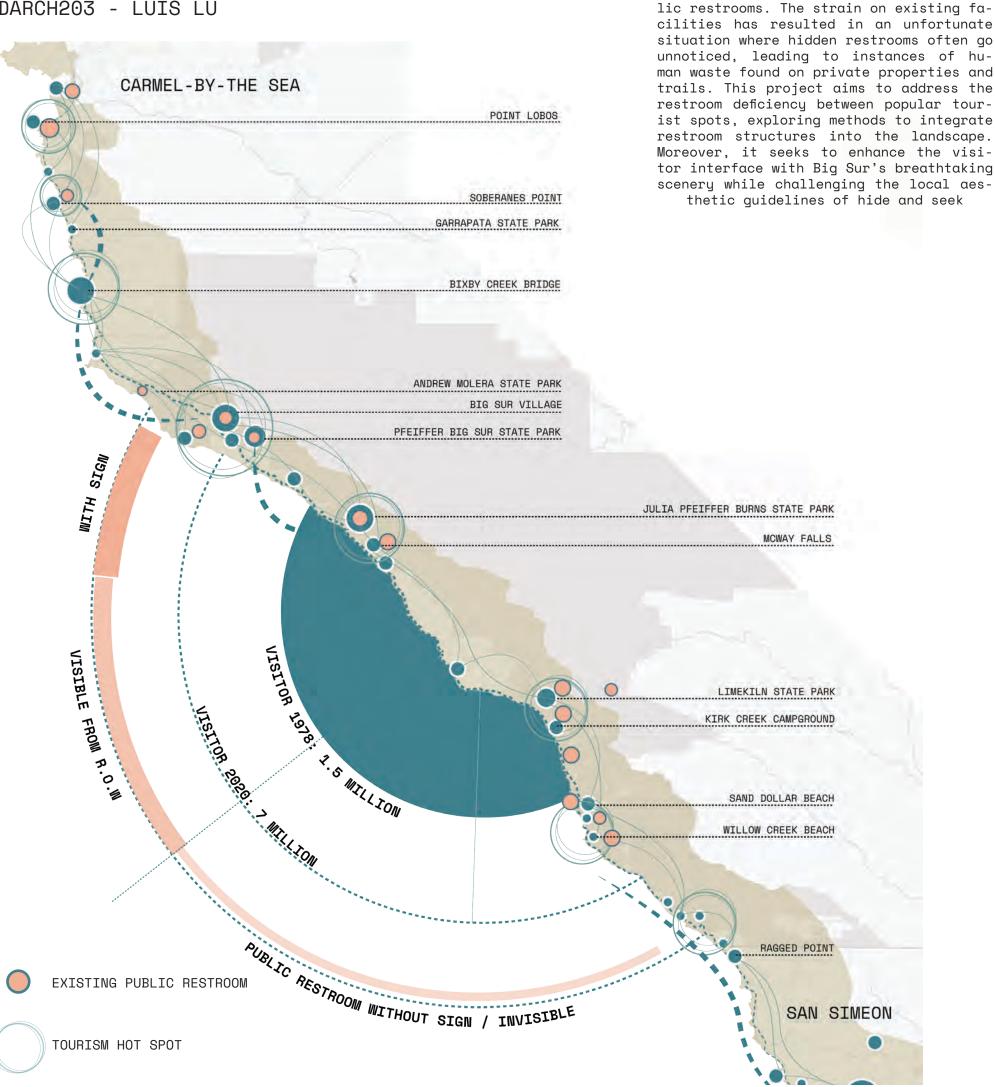




BRIDGING THE GAPS

WAYFINDING . RELIEF . INTERFACE


LDARCH203 - LUIS LU

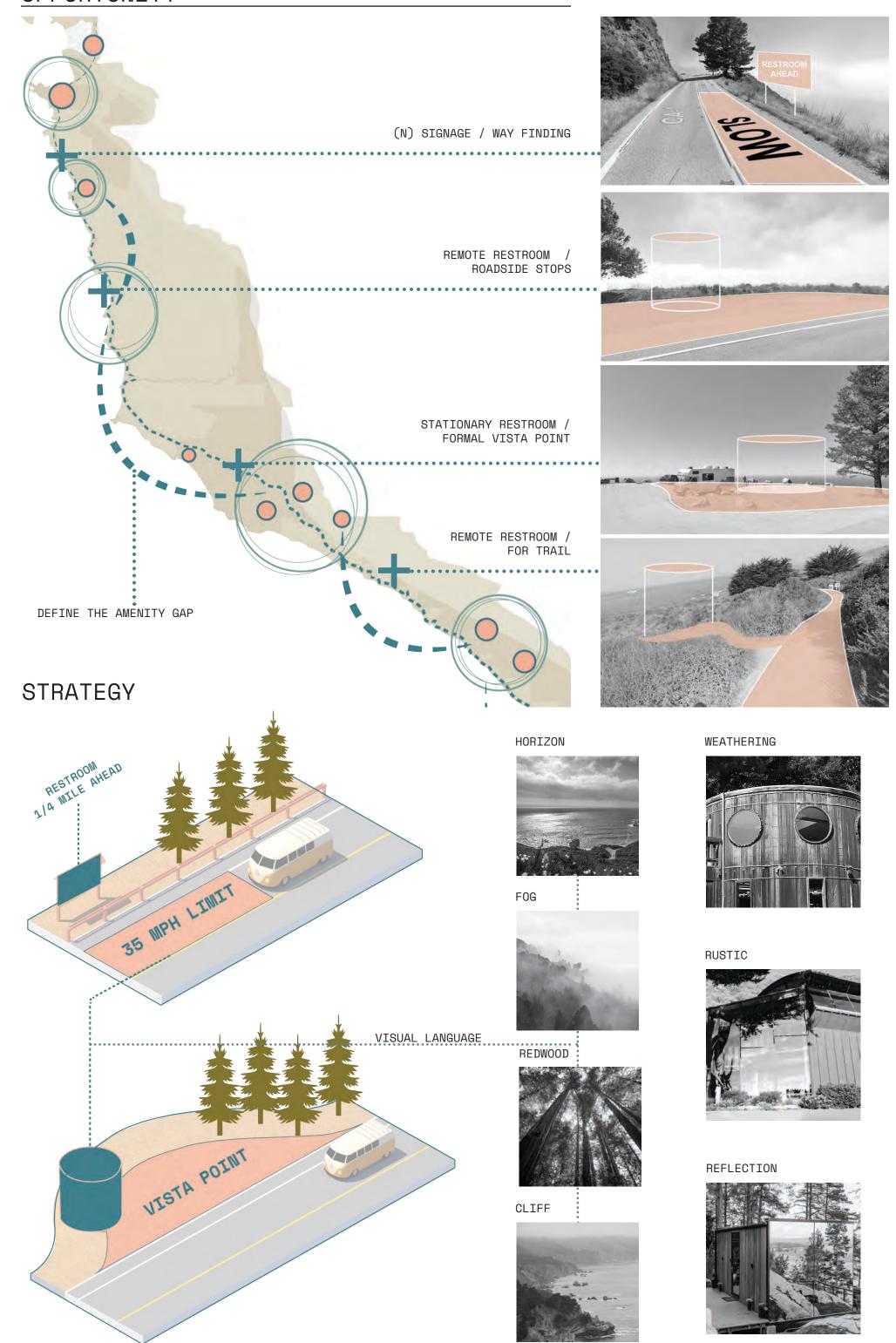


California's famed Big Sur coastline along

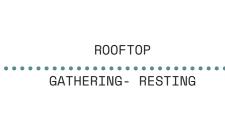
Highway 1 is celebrated for its awe-inspiring beauty, beckons millions of visitors each year. However, the surge in tourism

has posed challenges to local amenities, particularly the inadequate number of pub-



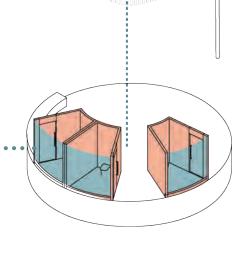


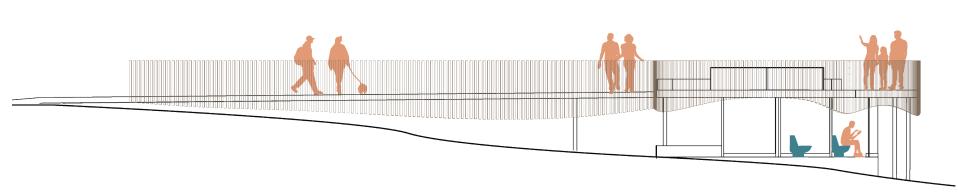






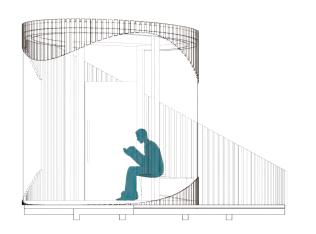
RESTROOM UNIT
DISPOSING AND VIEWING

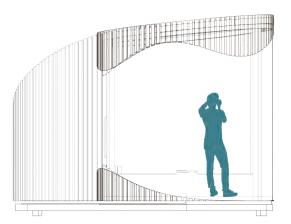


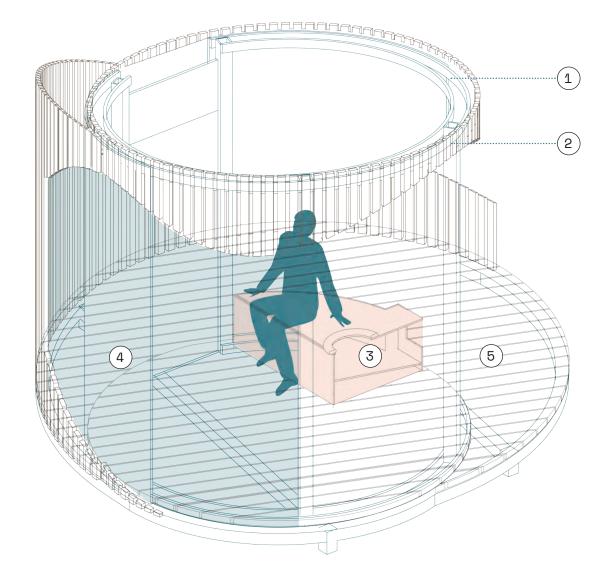




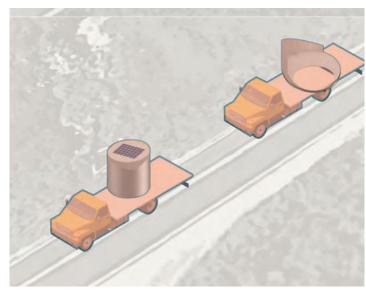




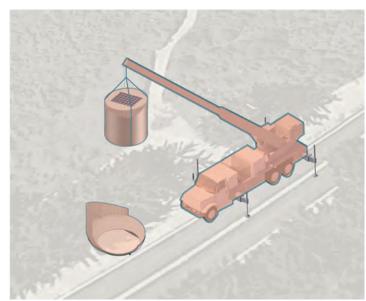




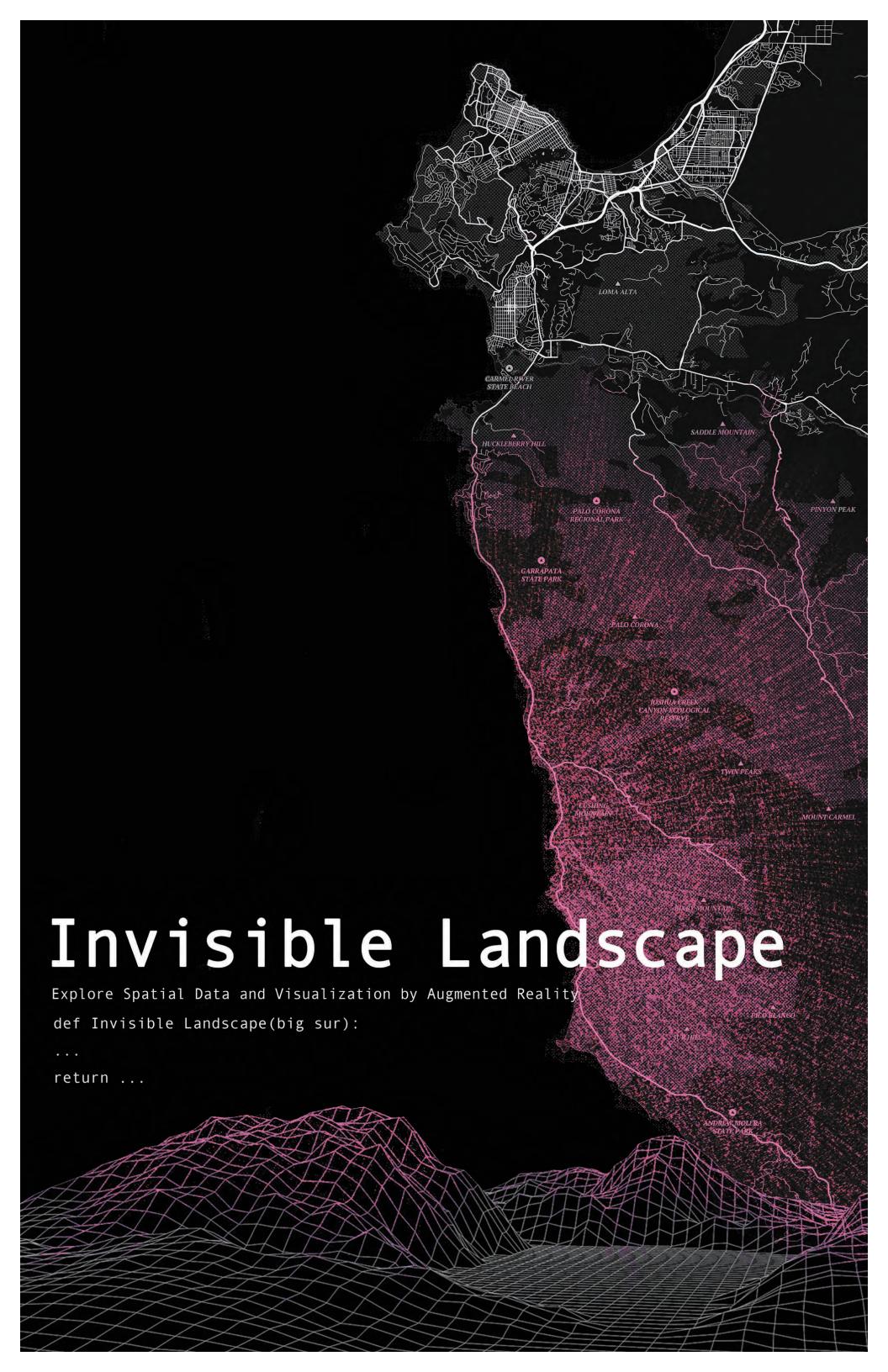
PREFABRICATED UNITS TRANSPORT

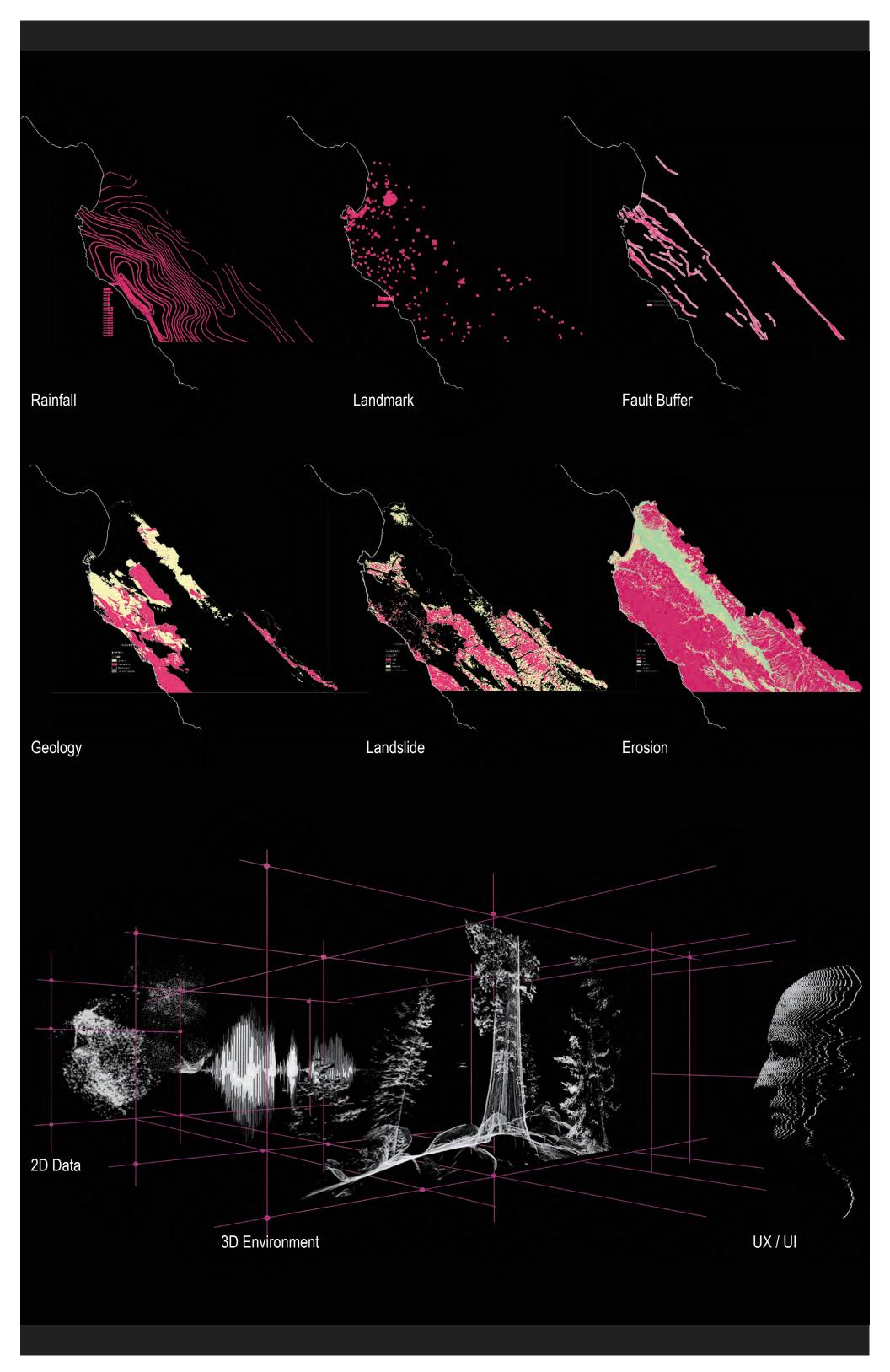


INSTALLATION ON SITE



- 1. Prefabricated metal frame w/ $\ensuremath{\mathsf{HSS}}$ posts
- 4.Two-way mirror
- 2.2x2 cedar wood slats, secure to metal frame
- 5. 2x6 cedar deck boards
- 3. Built-in toilet w/ composting chamber










01 DYNAMIC LANDSCAPE

Big Sur Interactive Installation Design

Course: LDARCH 203 Landscape Project Design

Instructor: Richard Hindle Location: Big Sur, California Time: Nov.-Dec. 2023

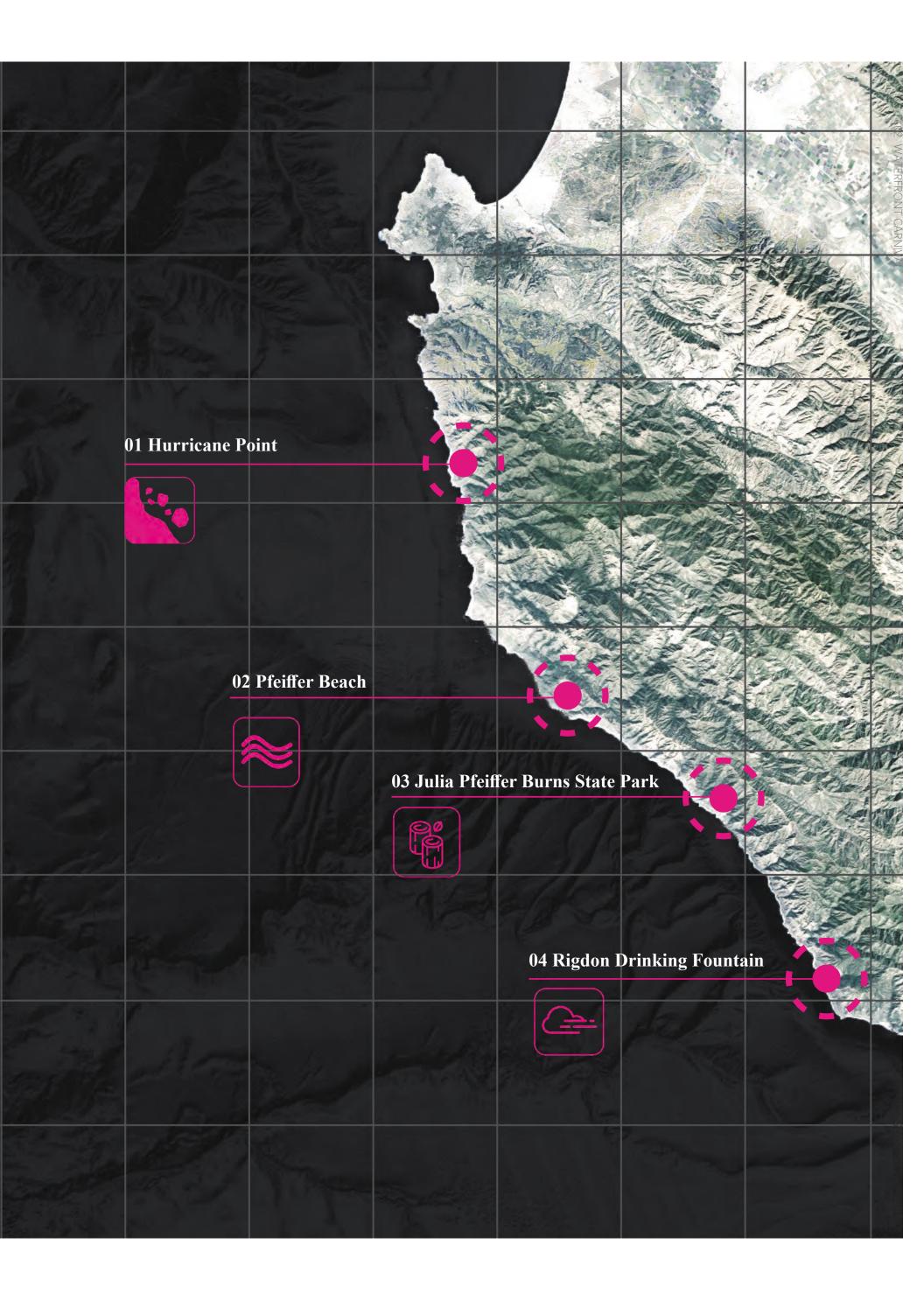
Type: Design studio, Individual



Project overview:

Big Sur's ever-changing landscape, characterized by elements like fog, tide, fire, and landslide, provides a dynamic canvas for artistic expression. Some of these changes unfold within a single day, while others take longer to manifest.

I envision harnessing these natural elements as my primary medium to craft a series of installations along Highway 1 in Big Sur. These installations, intentionally left incomplete, invite nature to take the reins and become the finishing touch, fostering a dynamic interaction between art and the environment.



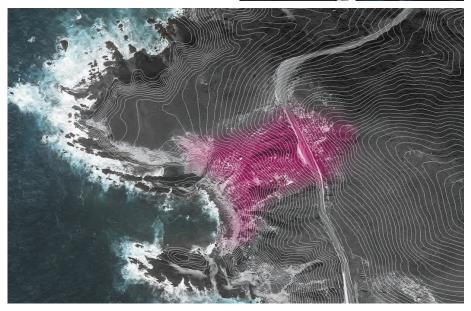


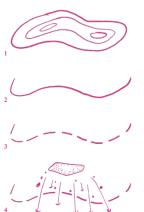
Hurricane Point Slide

Hurricane Point is notably susceptible to landslides. The descent of dirt and rocks down the slopes not only deposits sediments on the roads but also causes considerable and potentially severe damage, making it crucial to navigate this terrain with caution.












Concept-Falling Platforms

This installation draws its inspiration from contour lines, which exhibit smoothness on a stable and normal slope but take on a zigzag pattern in the event of a landslide. Along a chosen contour line, I strategically placed a series of platforms, all initially aligned at the same level, creating the appearance of a straight line.

However, in the event of a landslide, the falling dirt would accumulate on these platforms, exerting weight that pushes them down proportionally. As a result, the once straight line of platforms becomes dynamically altered, reflecting the impact of the natural forces at play.






Pfeiffer Beach

In this part, the tide the central element of my design. I aim to artistically shape the setiments to visually represent the fluctuations in tide levels over a specific time frame. This approach allows me to capture the essence of the tide's dynamic nature in a tangible manner.







Highest tide over October: 6.3ft/1.92m

Lowest tide over October -0.7 ft/-0.21m

Height Difference: 7 ft/2.13m





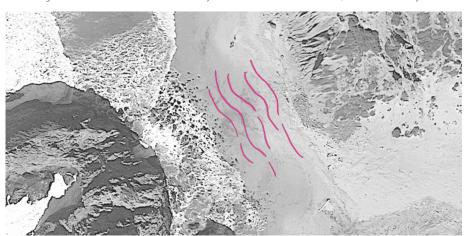





Normal Scenario: Tide goes up and down along the beach

After inserting a rataining wall, a stair is formed by tide

After inserting a series of rataining walls, stairs are formed by tide







Pfeiffer Big Sur State Park

Situated within Pfeiffer Big Sur State Park, the site is surrounded by redwood trees and lush bushes. Its proximity to notable facilities like the Big Sur Lodge, Redwood Deck, and Campfire Center adds to its appeal, making it easily accessible and drawing visitors to this captivating location.











The intentional use of controlled fires by Native Indian communities has demonstrated effectiveness in fire control. By thoughtfully selecting trees for controlled burns, this practice not only diminishes the potential for wildfires but also enhances the available open space, contributing to a safer environment.





Dynamic processes

1. Tree Ring













Fog


Rigdon Drinking Fountain

Fog is frequent Big Sur, manifesting suddenly and dissipating just as quickly. Inspired by this ever-changing natural phenomenon, I conceived the notion of transforming fog into tangible water, creating a visual representation that captures the dynamic essence of the landscape.















The rationale behind the setup involves utilizing a fog net to condense the fog into water, which is then stored in a sink for future use.







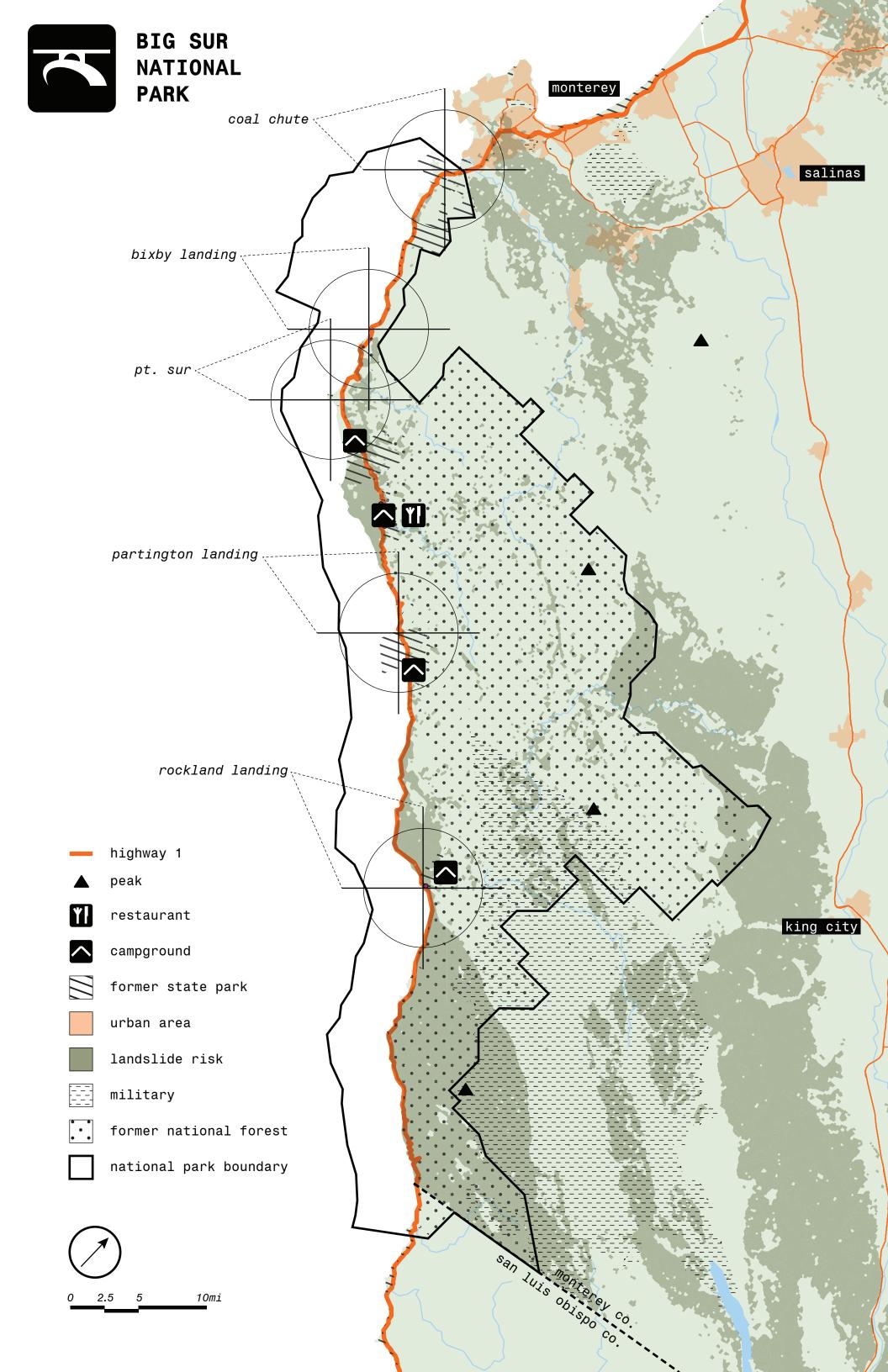


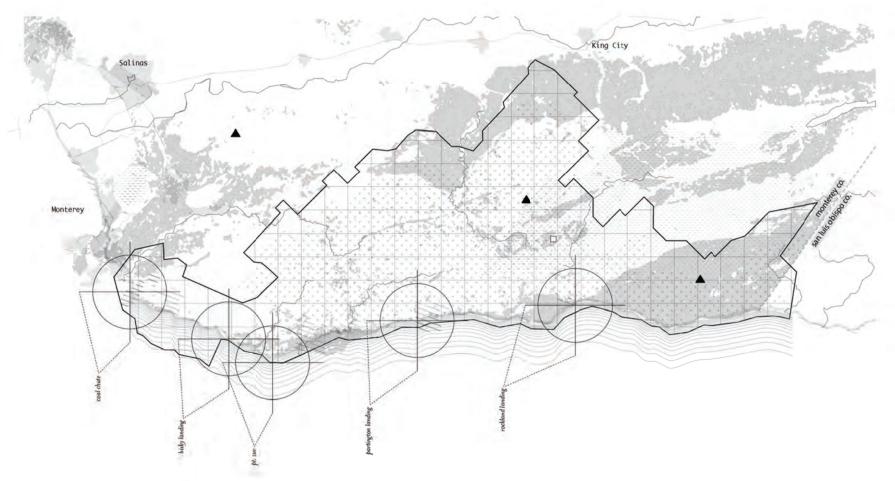
The Big Sur

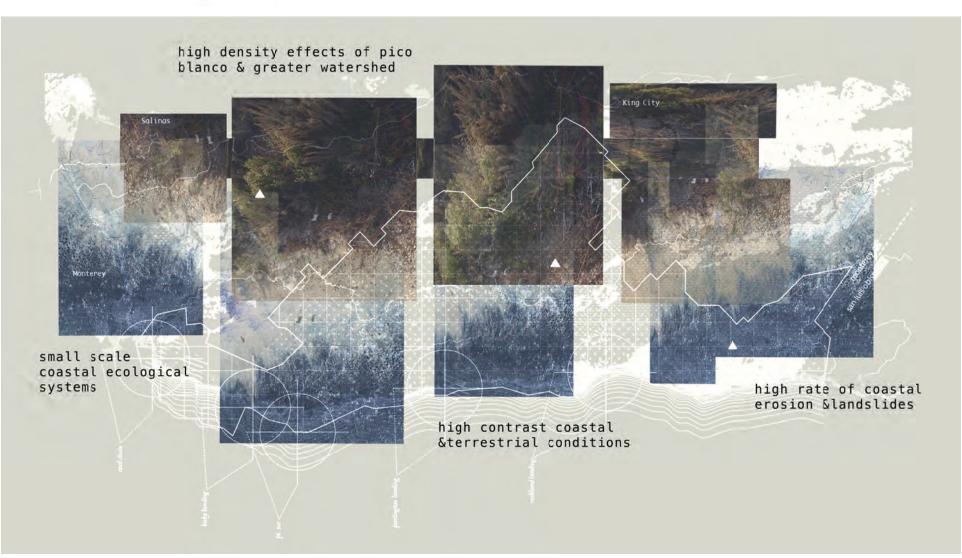
National Park



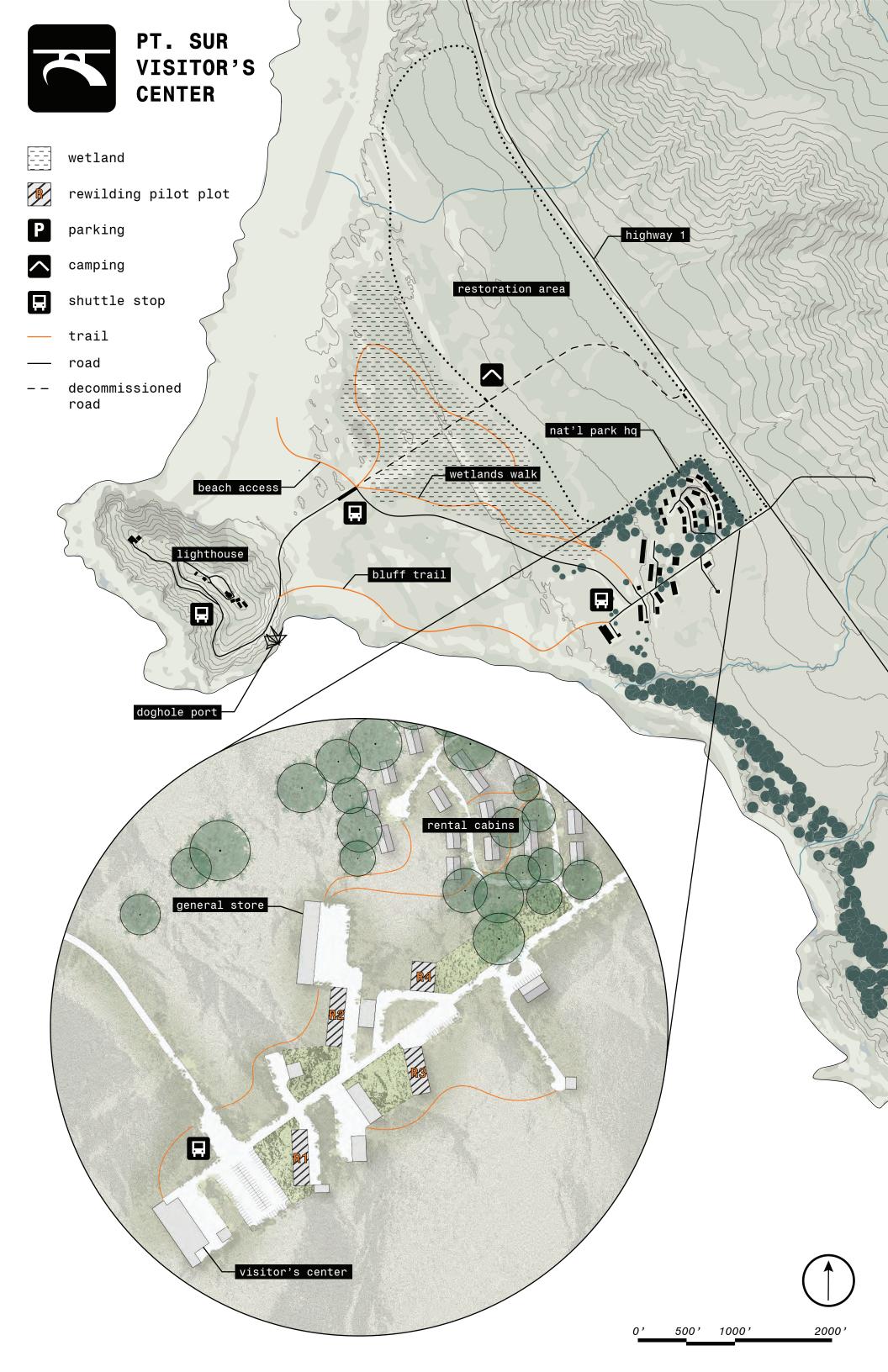
Big Sur has 4.5 to 7 million visitors annually, equivalent to Yosemite National Park. Big Sur has far less funding and tourist infrastructure as it is a loose collection of state parks, national forest, and private land. This project envisions a National Park in Big Sur that unifies the region and sets up a system better equiped to deal with millions of visitors.















[Animal Exposure] Families and tourists embrace the natural processes of Big Sur.






Historical doghole ports of Big Sur serve as a source of inspiration for the redesign and expansion of the region. The original location of each doghole port is the site of a new tourist infrastructure. The footprints of Big Sur's doghole ports present opportunities for land-sea connection and programmatic development.

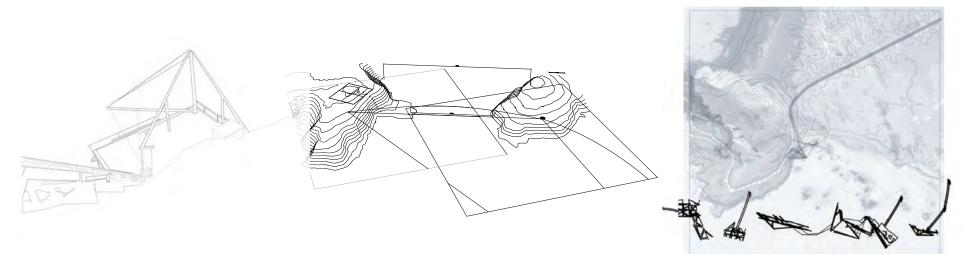


[Doghole Ports] Site Analysis





The exploration of doghole ports as architectural precedent plays an essential role in this master plan proposal. How can users best engage with the natural processes? How can a conservation-based approach to design inspire new programming?





formal processing of historic typologies





speculative intervention footprints bridging land and sea





The Big Sur National Park

Using the palimpsest of the doghole ports presents a logic to reorganize Big Sur as a new National Park. The new ports as tourist infrastructure allow for a greater connection to the Pacific Ocean. This will reduce pressure on overburdened and underfunded facilities along Highway 1.





THIS RESEARCH WAS SUPPORTED BY
THE PETER SATHER CENTER FOR ADVANCED STUDY AT UC BERKELEY

INQUIRIES DIRECTED TO RLHINDLE(at)BERKELEY.EDU